

## NIPPLE PEAK RANCH 1198 Lometa Rd. Bronte, TX 194 Acres | \$799,950

be accurate in all material respects, but no implied, as to list accuracy or completeness is made by any party. Recipients should conduct their own investigation and analysis





# PROPERTY DESCRIPTION

A unique hunting/recreational property with a prominent geologic feature (Nipple Peak), a wet weather creek, multiple ponds, lots of wildlife, two water wells, and a 2015 3 bed /2 bath manufactured home. This property was used extensively by early inhabitants as evidenced by numerous grinding mortars, numerous points, and tools found by the owner. Opportunities abound on this property which is conveniently located just 30 minutes north of San Angelo.

Starting at the south end of the property, one will find the prominent feature, Nipple Peak, which tops out at 2240 ft. One only needs to climb halfway up the peak to have tremendous views over the Colorado River Valley and Callahan Divide to the north. From Nipple Peak, the property slopes downward to the north with the low point being 1900 ft. in the channel of Live Oak Creek. This wet weather creek meanders across the property on the northern third. Two other tributaries cross the property and help supply four small ponds.

Along the west boundary, there is a small rise that was likely the site of an Indian camp. There are numerous grinding mortars and evidence of burned rock middens that early people would use to cook the food that was ground in the mortars. In and around this area, the owner has found many points and flakes. In some areas, the ground is littered with flakes and debitage from knapping. The owner has also found points on the side of Nipple Peak as well.

Centrally located on the property is a 2015 2200sq. ft. 3 bed/2 bath manufactured home. The home has 2x6 framing and is skirted with r-panel. There are two carports, a 3-bay pole barn, and a shop for extra parking and storage. The home is serviced by a water well with a 2500-gallon cistern for extra storage. There is an additional water well at the entrance that could be used to supplement a pond nearby.


The property is perimeter fenced in fair to good condition with one cross fence. There are three hunting blind locations with feeders which can be conveyed subject to negotiation.

The property is qualified for the Agricultural Valuation. 2022 taxes were approximately \$2200.00.

Copyright 2023 Grand Land Realty, LLC The material contained in this document is to be reliable. The information is believed to be accurate in all material respects, but no is made by any party. Recipients should conduct their own investigation and analysis

of the information described herein.







SCAN HERE TO VIEW MORE OF NIPPLE PEAK RANCH

# GRASSES

Sideoats Grama Hairy Grama Little Bluestem threeawn

## SHRUB & FORB

Whitebrush, Kidneywood, Catclaw Acacia, Lotebush, Green Briar, Texas Persimmon, Vine Ephedra, Agarita, Texas Sotol, Sasahuista, Allthorn, Tasajillo, Prickly Pear, and Prairie Tea

# TREES

Mesquite, Cedar Black walnut Hackberry Osage Orange

#### WILDLIFE

Whitetail Deer Feral Hogs White-wing Dove Turkeys

## UTILITIES

Water well with 2,500gallon cistern Electricty on-site Septic on-site

Copyright 2023 Grand Land Realty, LLC The material contained in this document is based in part upon information furnished to Grand Land Realty, LLC. by sources deemed to be reliable. The information is believed to be accurate in all material respects, but no representation or warranty, expressed, or implied, as to list accuracy or completeness is made by any party. Recipients should conduct their own investigation and analysis of the information described herein

of the information described herein.





## LOCATION

Coke County

14 miles to Bronte, 28 miles to San Angelo, 55 miles to Sweetwater, 70 miles to Abilene, 115 miles to Midland, 165 miles to Lubbock, 225 miles to Ft. Worth, 230 miles to Austin, and 40 miles to the San Angelo Regional Airport.

# DIRECTIONS

From San Angelo, take TX-208 north 21 miles, turn right on FM 2662 and go 3.5 miles, turn right on Lometa Rd., go 1.5 miles, property will be on right. Look for sign on gate.

Copyright 2023 Grand Land Realty, LLC The material contained in this document is based in part upon information furnished to Grand Land Realty, LLC. by sources deemed to be reliable. The information is believed to be accurate in all material respects, but no representation or warranty, expressed, or implied, as to list accuracy or completeness is made by any party. Recipients should conduct their own investigation and analysis of the information described berein

of the information described herein.

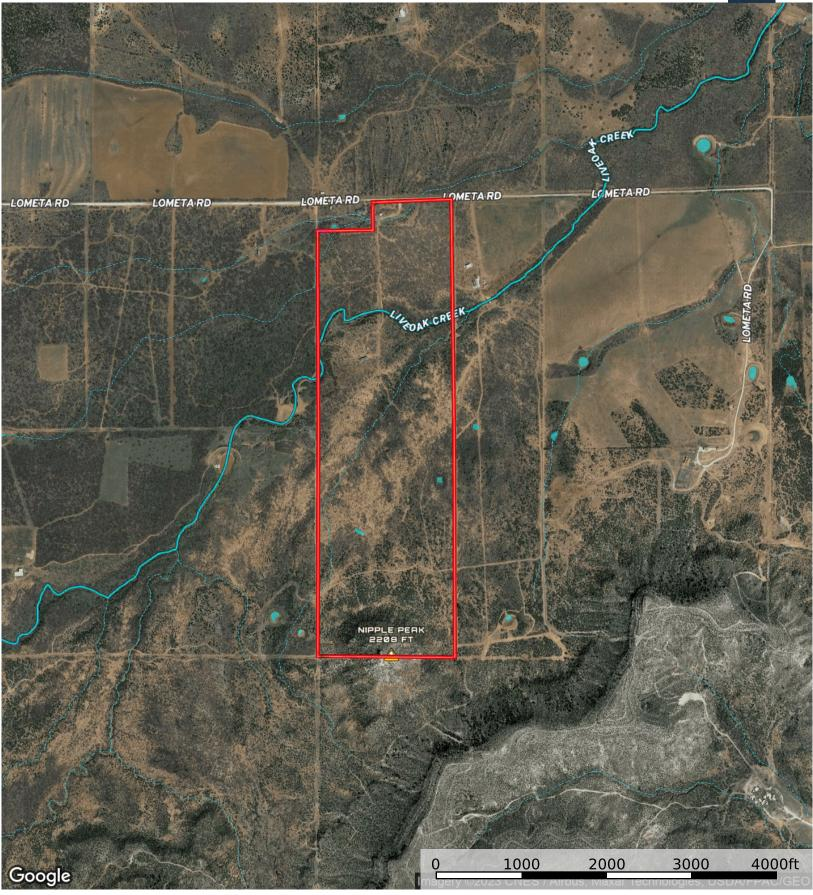




#### **1198 Lometa Rd. Bronte, TX**







Boundary ----- Stream, ------

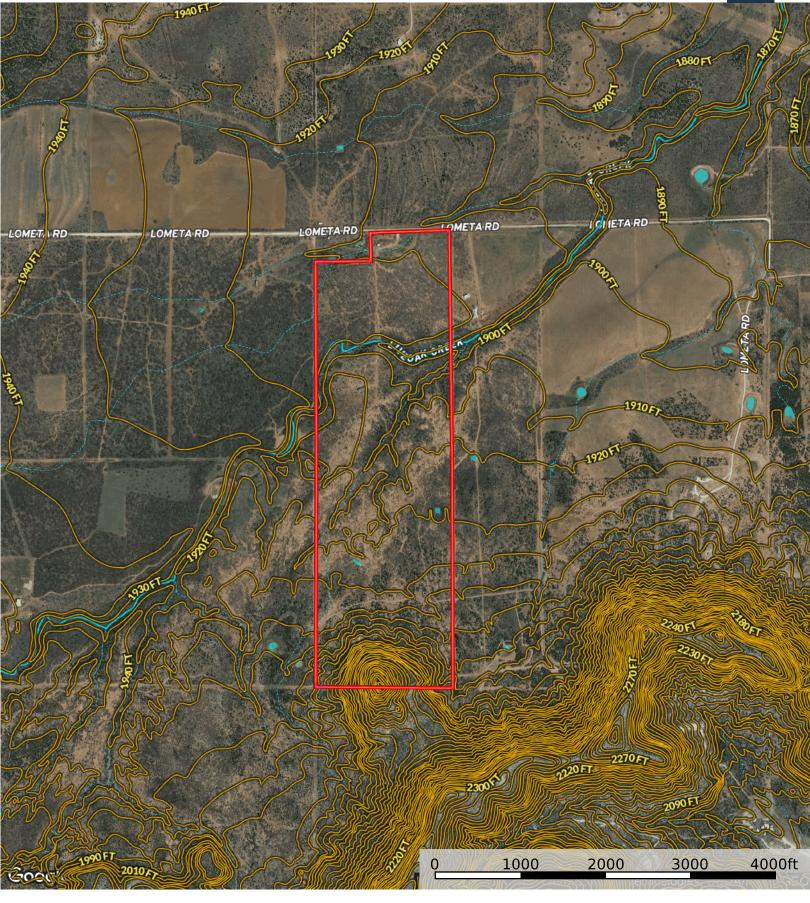
River/Creek Water Body



#### **1198 Lometa Rd. Bronte, TX**

Coke County, Texas, 193 AC +/-



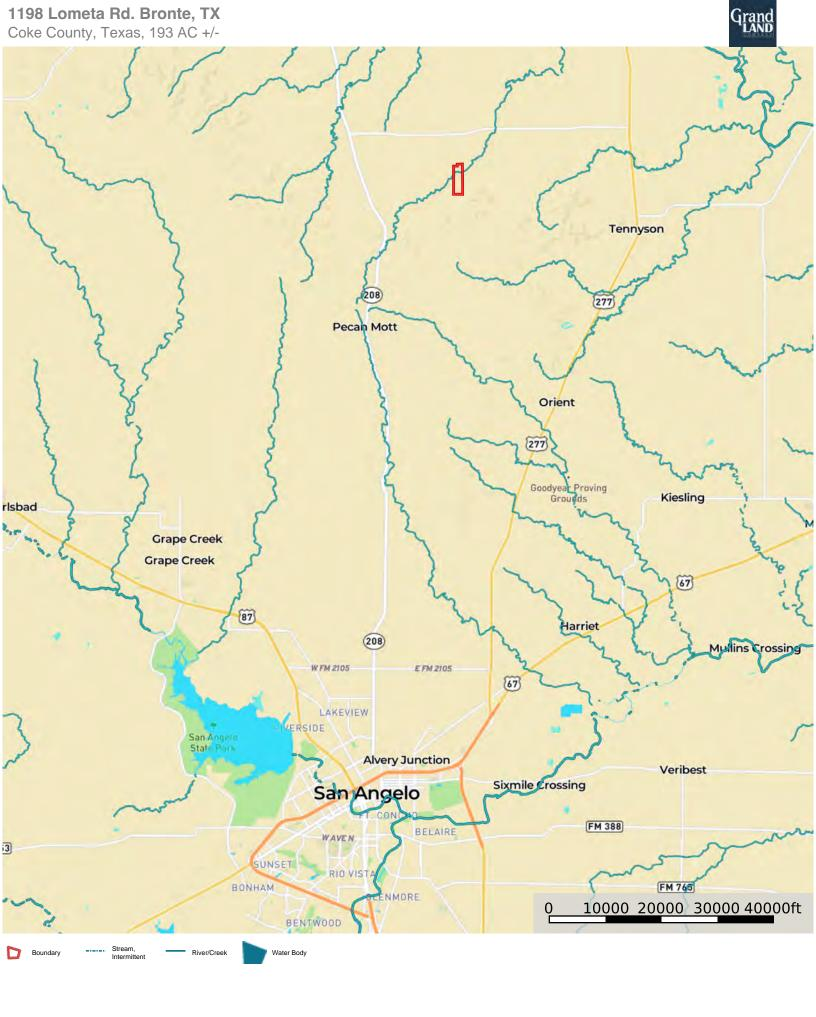


Boundary ----- Stream, \_\_\_\_\_

Water Body

River/Creek

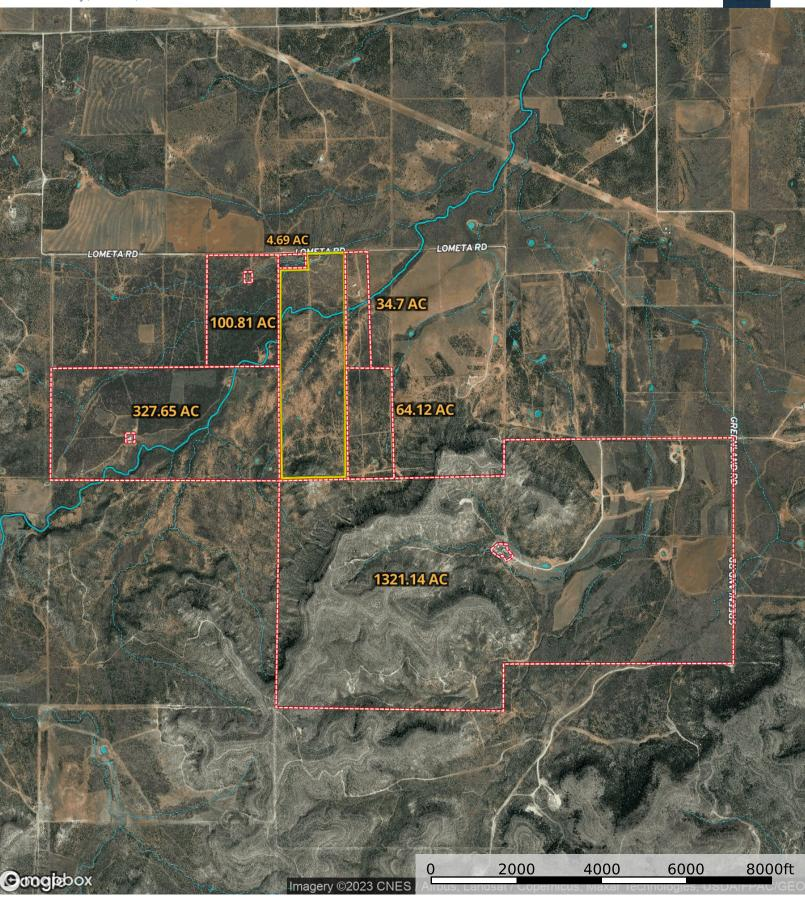






#### **1198 Lometa Rd. Bronte, TX** Coke County, Texas, 193 AC +/-





Water Body

River/Creek

info@grandland.com P: 512-497-8284 info@grandland.com

Boundary 1

Boundary

Stream, Intermittent



The information contained herein was obtained from sources deemed to be reliable. Land id<sup>TM</sup> Services makes no warranties or guarantees as to the completeness or accuracy thereof.