

CAPROCK RIDGE RANCH

TBD Caprock Ridge Rd, Helotes, TX 52 Acres | \$649,950



implied, as to list accuracy or completeness is made by any party. Recipients should conduct their own investigation and analysis of the information described herein.





PROPERTY DESCRIPTION

Two 26-acre tracts in the private gated community of Canyon Creek Preserve located just outside Helotes, TX. Build your dream home overlooking the San Geronimo Creek Valley with tremendous, long-range views. These tracts have multiple build sites, including a ridge-top location and below the rim location, both of which have great views and privacy. This Ag-exempt community has paved roads, is in the highly rated Northside ISD, and is conveniently located less than 30 minutes from Boerne and the San Antonio International Airport.


This property is classic Hill Country with long-range views and dramatic topography from the high ridgeline to the steep canyons with over 310' of elevation change.

But don't let the ruggedness of this property fool you; there are multiple build sites for your dream home. The majority of the property is a closed canopy Oak-Juniper woodland with excellent plant diversity.

The property has approximately 1800' of frontage on Caprock Ridge Rd. Electricity runs along the road. A water well will be needed. Other wells within the community range from 650-770' in depth. A septic system will be required.

The property is qualified for the Agricultural Valuation via a cooperative grazing agreement within the community. 2022 taxes were approximately \$200. The Canyon Creek Preserve HOA has an annual fee of \$1,850.

Copyright 2023 Grand Land Realty, LLC The material contained in this document is based in part upon information furnished to Grand Land Realty, LLC. by sources deemed to be reliable. The information is believed to be accurate in all material respects, but no representation or warranty, expressed, or implied, as to list accuracy or completeness is made by any party. Recipients should conduct their own investigation and analysis of the information described herein.





SCAN HERE TO VIEW MORE OF CAPROCK RIDGE RANCH

TREES

Live Oak Spanish Oak Ashe Juniper Sycamore Texas Redbud

GRASSES

Little Bluestem Silver Bluestem KR Bluestem Seep Muhly Hairy Grama

BRUSH

Mountain Laurel, Texas Persimmon, Agarita, Green Briar, Flame Leaf Sumac, Evergreen Sumac, Twisted Leaf Yucca, Texas Sotol, and Sacahuista

FORB

Lindheimer's Senna, Texas Creeping Oxeye, Upright Prairie Coneflower, Prairie Tea, Maidenhair Fern, and House Holly Fern

WATER

UTILITIES

Well needed

Nearby wells are approximately 650-770' deep Electric available at the road. Septic needed.

Copyright 2023 Grand Land Realty, LLC The material contained in this document is based in part upon information furnished to Grand Land Realty, LLC. by sources deemed to be reliable. The information is believed to be accurate in all material respects, but no representation or warranty, expressed, or implied, as to list accuracy or completeness is made by any party. Recipients should conduct their own investigation and analysis of the information described herein

of the information described herein.





LOCATION

Medina County

3 miles to Hwy 16, 14 miles to Helotes, 22 miles to Boerne and Bandera, 32 miles to downtown San Antonio and the San Antonio International Airport.

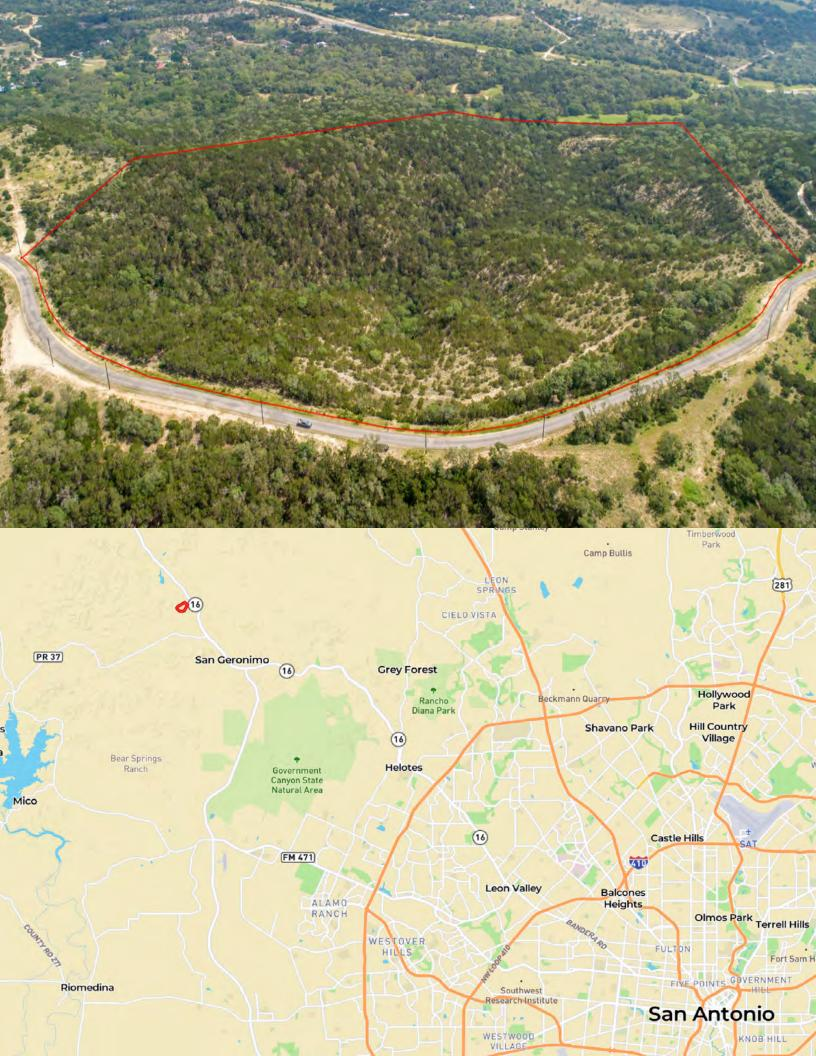
DIRECTIONS

From San Antonio take Hwy 16 west to Park Road 37, turn left and go 1.2 miles, turn right on Canyon Creek, go 1.1 miles, turn left on Caprock Ridge, property will be on the right. Sign on property.

Copyright 2023 Grand Land Realty, LLC The material contained in this document is to be reliable. The information is believed to conduct their own investigation and analysis

of the information described herein.













Lots 6-7 Canyon Creek Rd, Helotes, TX 78023 Texas, 52.033 AC +/-





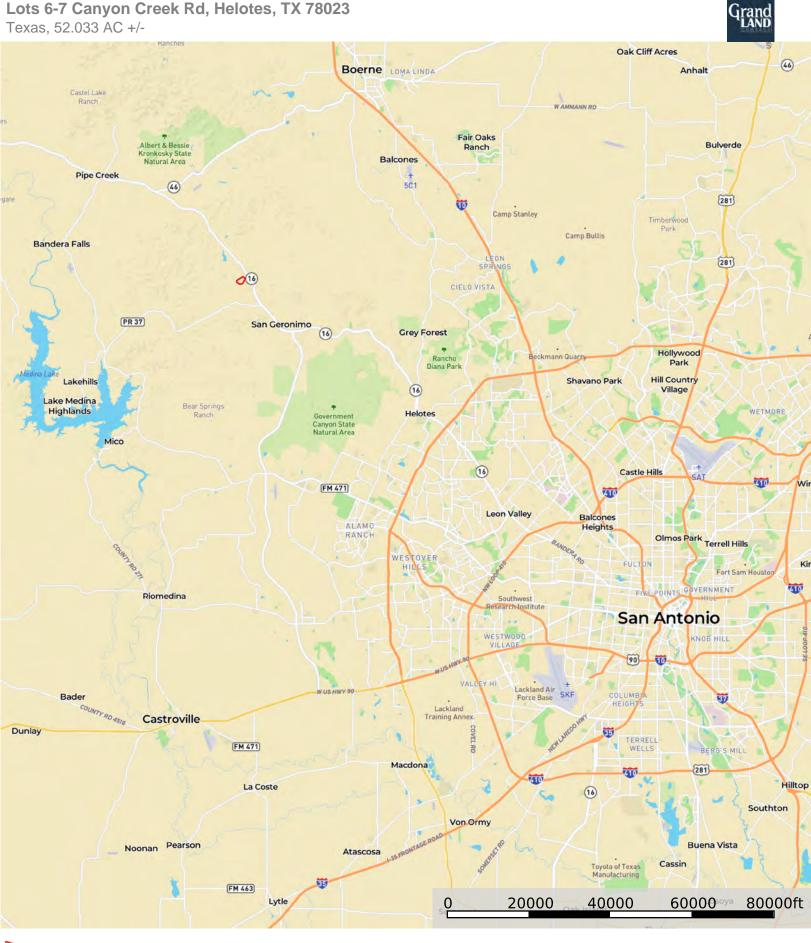




The information contained herein was obtained from sources deemed to be reliable. Land idTM Services makes no warranties or guarantees as to the completeness or accuracy thereof.

Lots 6-7 Canyon Creek Rd, Helotes, TX 78023

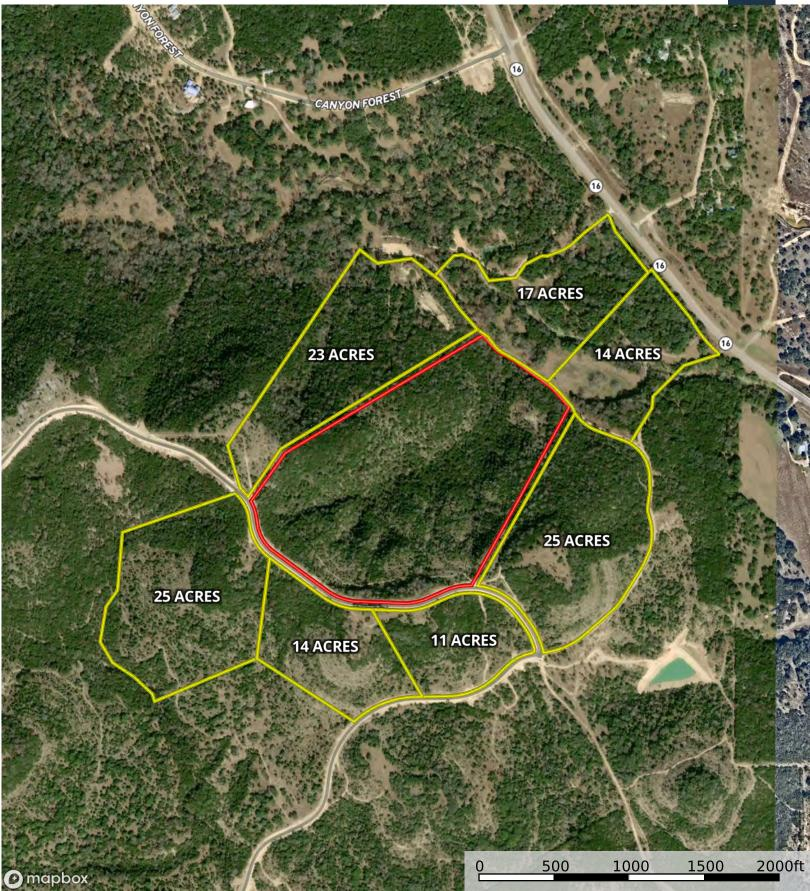
Texas, 52.033 AC +/-



D Boundary

Lots 6-7 Canyon Creek Rd, Helotes, TX 78023 Texas, 52.033 AC +/-





D Boundary 1 D Boundary



The information contained herein was obtained from sources deemed to be reliable. Land idTM Services makes no warranties or guarantees as to the completeness or accuracy thereof.